# **BOARD OF SUPERVISORS**

# **MADISON COUNTY, MISSISSIPPI**

Department of Engineering Tim Bryan, P.E., PTOE, County Engineer 3137 South Liberty Street, Canton, MS 39046 Office (601) 855-5582 FAX (601) 859-5857

#### **MEMORANDUM**

February 13, 2024

To: Casey Brannon, Supervisor, District I Trey Baxter, Supervisor, District II Gerald Steen, Supervisor, District III Karl Banks, Supervisor, District IV Paul Griffin, Supervisor, District V

From: Tim Bryan, P.E., PTOE County Engineer

Re: Comcast Utility Permit

The Engineering Department recommends approval for the permit application for Comcast to place approximately 5164' of fiber in new conduit with new peds along the county roads listed below.

- Johnson Lane
- Sweetbriar Circle

Revised: 2/14/2019



# PERMIT APPLICATION FOR THE CONSTRUCTION OR ADJUSTMENT OF A UTILITY WITHIN COUNTY ROAD RIGHT-OF-WAY

<b>Utility Information:</b>	Utility Name: 🖰	JMCAST					
Address: 121 MARKETRIDGE DR			City/State/Zip: RIDGELAND MS 39157  Contact's Phone: 615-522-4346				
Contact Person: KENNETH GOSS		<del> </del>					
Project Information	: County Road Na	ime:	TBRIAR CI				
Beginning Location:	32.513868-90.046	1,3		han one road right-	, ,, ,,	,	, ,
Length of Project:	2582'	Section: _	25	Township:	8N	Range: _	2N
Description of Work:	COMCAST WILL ST	CART AT EXS	STING POL	E THEN BORE	ACROSS J	OHNSON LN	ГО
SWEETBRIAR CIR THE FOR EXACT LOCATION	EN PLACE 2582' OF PR						
X Check Box if Appen	dix 1 is to be include	d as a part of	this Appli	cation			

Whereas the above stated Utility makes application to the **Madison County Board of Supervisors** for a Construction Permit. Attached hereto are drawings and plans for the construction of the above facilities located within Madison County owned public rights-of-way. Once stamped by the Madison County Engineering Department, these plans shall not be changed or altered without written approval of the County Engineer, or his representative. A copy of the approved permit and plans shall be on-site at all times during construction.

The Applicant Utility shall comply with all policies, procedures and construction practices as outlined in *A Policy for The Accommodation of Utility Facilities within the Right-of-Way of all Public County Roads* (hereinafter referred to as the "Policy"), as adopted on November 1, 2005, by the **Madison County Board of Supervisors**, and which is hereby made a part of this Application Agreement.

If facilities are to be located within the Rights-of-Way of the County-Federal or State Aid System, Applicant Utility also agrees to comply with applicable provisions of *S.O.P. No. SA II-2-8, Accommodation of Utilities on Rights-of-Way,* issued by the State Aid Engineer and dated July 1, 2005.

The Applicant Utility understands and agrees that, except as herein granted, no right, title, claim, or easement to said road right-of-way is granted by the issuance of this permit. If this Utility is listed in the general provisions of the Policy, it will be adjusted to comply with same without cost to the County, unless the variance from the Policy has been approved by the granting of the Permit pursuant to this Application.

The Applicant Utility further understands that the Utility's engineering, plant, or other personnel will be responsible for the staking and construction supervision of the work set out above and as shown on the attached plans. If work impacts traffic in any way, the appropriate traffic control shall be installed per the *Manual of Uniform Traffic Control Devices*, Latest Edition.

The Applicant Utility understands that the County Engineer, or his representative, may issue a Stop Work Order at any time if it is deemed that site conditions are not suitable for construction or if any of the requirements of this permit are not being met.

Many County Roads have variable Rights-of-Way and/or no Right-of-Way at all and are maintained under a Prescriptive Easement. It is the sole responsibility of the Applicant Utility to verify the existence and limits of public rights-of-way. If none exists, it is the

responsibility of the Applicant Utility to acquire an easement for their Facilities from the applicable property owner(s). Madison County in no way verifies the limits of Right-of-Way as shown on the permit application.

The Applicant Utility shall be responsible for all future maintenance and repair of the facilities installed under this permit. The Applicant Utility shall make future adjustments to, or relocate, the facilities located within road or highway right-of-way when required for road or highway widening or other road or highway construction at no cost to Madison County. The Applicant Utility shall relocate said utilities within sixty (60) days of notification by County by registered mail, return receipt requested, unless otherwise designated by the County Engineer. Further, any maintenance, repair, or construction shall be done in such a manner as to occasion no unreasonable interference with the normal flow and safety to traffic and at the expense of the utility company. When reasonable care has been taken to locate said utility facilities within the right-of-way, the Applicant Utility understands that any damages caused by routine maintenance and construction by County forces shall be borne by the Applicant Utility.

The Applicant Utility further agrees to indemnify and hold Madison County harmless for any and all claims, accidents, damages, liabilities and expenses occasioned wholly, or in part, by any act or omission of applicant, its agents or employees. In case County shall, without fault on its own part, be made a party to any litigation commenced by or against applicant, then applicant shall protect and hold County harmless, and shall pay all costs, expenses and reasonable attorney's fees incurred or paid by County in connection with said litigation.

All underground facilities shall be installed at a depth equal to or greater than 48" below the lowest adjacent grade.

All pipes carrying liquid shall be encased under County maintained roads.

WITNESS the signature of the Applicant this the 13TH day of FEBURARY , 2024

	By:Kenneth Goss(Applicant Signature)
	Title:Comcast Coordinator
Noto.	Applicant wouth to an applicate of the Hillity around in this application. The Madican County Pound of Communicate will not accoming

Note: Applicant must be an employee of the Utility named in this application. The Madison County Board of Supervisors will not recognize a Contractor, Subcontractor, Agent, or Consulting Engineer as the Applicant. Utility Company shall be fully responsible for all work performed under this application.

I, or my authorized representative, have reviewed this application and determined that the drawing, sketches, and plans submitted by the Applicant meet the requirements of *A Policy for The Accommodation of Utility Facilities within the Right-of-Way of all Public County Roads.* 

APPROVED

By By timothy.bryan at 1:38 pm, Feb 14, 2024

Im Bryan, P.E.

AGREED TO AND APPROVED BY:	County Engineer
Madison County Board President	Date:
ENTERED INTO THE MINUTES OF THE BO	DARD OF SUPERVISORS OF MADISON COUNTY, MISSISSIPPI ON THIS
DAY OF	, 20

# Appendix 1

County Road Name:	JOHNSON LN					
	32.513868-90.046279		Ending Location: 32.513841-90.046414			
			25 Township:			
Description of Work: COMCAST WILL ALSO			XSTING POLE THEN I	BORE 43'	ACROSS JOH	NSON LN
County Road Name:	SWEETBRIAR CI	R				
Beginning Location:	32.513841-90.0	46414	Ending Location:	32.51005	1-90.049231	
Length of Project:	2539'	Section:	Township:	8N	Range: _	2N
Description of Work:	PLACE 2539' O	F PROPOSED PE	DS ALONG SWEETBRIA	AR CIR.		
COMCAST WILL ALSO	O PLACE FIBER A	ND 2" CONDUIT.				
County Road Name:						
Beginning Location:			Ending Location:			
Length of Project:		Section:	Township:		Range: _	
Description of Work	:					
County Road Name:						
Beginning Location:			Ending Location:			
Length of Project:		Section:	Township:		Range: _	
Description of Work	:					
County Road Name:						
Beginning Location:			Ending Location:			
Length of Project:		Section:	Township:		Range: _	
Description of Work	:					



PREPARED BY:
NWA COMMUNICATIONS
5553 HWY 145
SHANNON, MS 38868
LANE WATTS / 662-687-1044
Iwatts@nwautilities.com
permits@nwautilities.com

SUBMITTED ON BEHALF OF:
COMCAST COMMUNICATIONS

121 MARKETRIDGE DR RIDGELAND, MS 39517
Kenneth Goss - 601-862-4834
kenneth goss@comcast.com



ENGINEERED FOR:





DISCLAIMER

THESE DRAWINGS AND SPECIFICATIONS
BEING ISSUED IN STRICT
CONFIDENCE AND SHALL NOT BE
REPRODUCED,
COPIED, OR USED FOR ANY PURPOSE
WITHOUT SPECIFIC WRITTEN PERMISSION

#### PROJECT TOTAL FOOTAGES

NEW AERIAL BUILD

NEW OVERLASH

NEW BURIED 2582'



# MATERIAL LIST

DESCRIPTION	QUANTITY
	[

#### PROJECT IDENTIFICATION

JB #: JB0001586469 ADDRESS: 166 SWEETBRIAR CIR

CITY, STATE, ZIP: CANTON MS 39046 COUNTY: MADISON

COUNTY: MAD DATE: 2/9/24

REVISION: 0

SHEET 1 OF 9

# **LEGEND**

## LINE TYPES

PROPOSED UNDERGROUND PROPOSED AERIAL **EXISTING CONDUIT EDGE OF TRAVEL** CENTERLINE LANE DIVIDER **RIGHT OF WAY** DRIVEWAY FENCE LINE PROPERTY LINE **SIDEWALK** RAILROAD WATER **SEWER** GAS STORM DRAIN **TELECOMMUNICATIONS POWER** —UNK— UNKNOWN UTILITY

# **ABBREVIATIONS**

EOP **EDGE OF PAVEMENT** R/W **RIGHT OF WAY** R RISER SD STORM DRAIN S/W SIDEWALK HDPE HIGH DENSITY POLYETHYLENE STA. STATION NUMBER **TELCO TELECOMMUNICATIONS** НН HANDHOLE D/W **DRIVEWAY** CONC. CONCRETE F/O FIBER OPTIC EC **EXISTING CONDUIT** 

# **SYMBOLS**

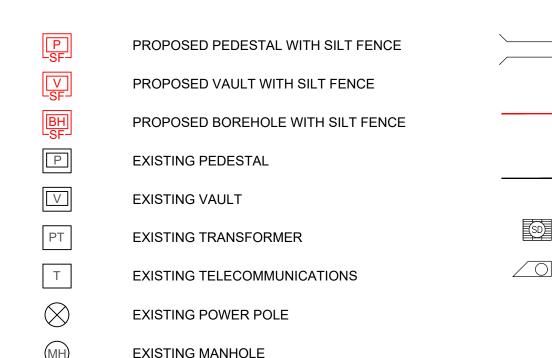
**BRIDGE RAIL** 

PROPOSED ANCHOR

**EXISTING ANCHOR** 

STORM DRAIN SYMBOLS

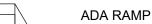
STORM DRAIN SYMBOLS



WATER VAULT

**RISER** 







**NORTH ARROW** 



FIRE HYDRANT



ENGINEERED FOR:





DISCLAIMER

THESE DRAWINGS AND SPECIFICATIONS
BEING ISSUED IN STRICT
CONFIDENCE AND SHALL NOT BE
REPRODUCED,
COPIED, OR USED FOR ANY PURPOSE
WITHOUT SPECIFIC WRITTEN PERMISSION

#### PROJECT TOTAL FOOTAGES

NEW AERIAL BUILD 0'

NEW OVERLASH

NEW BURIED 2582'

4	₹

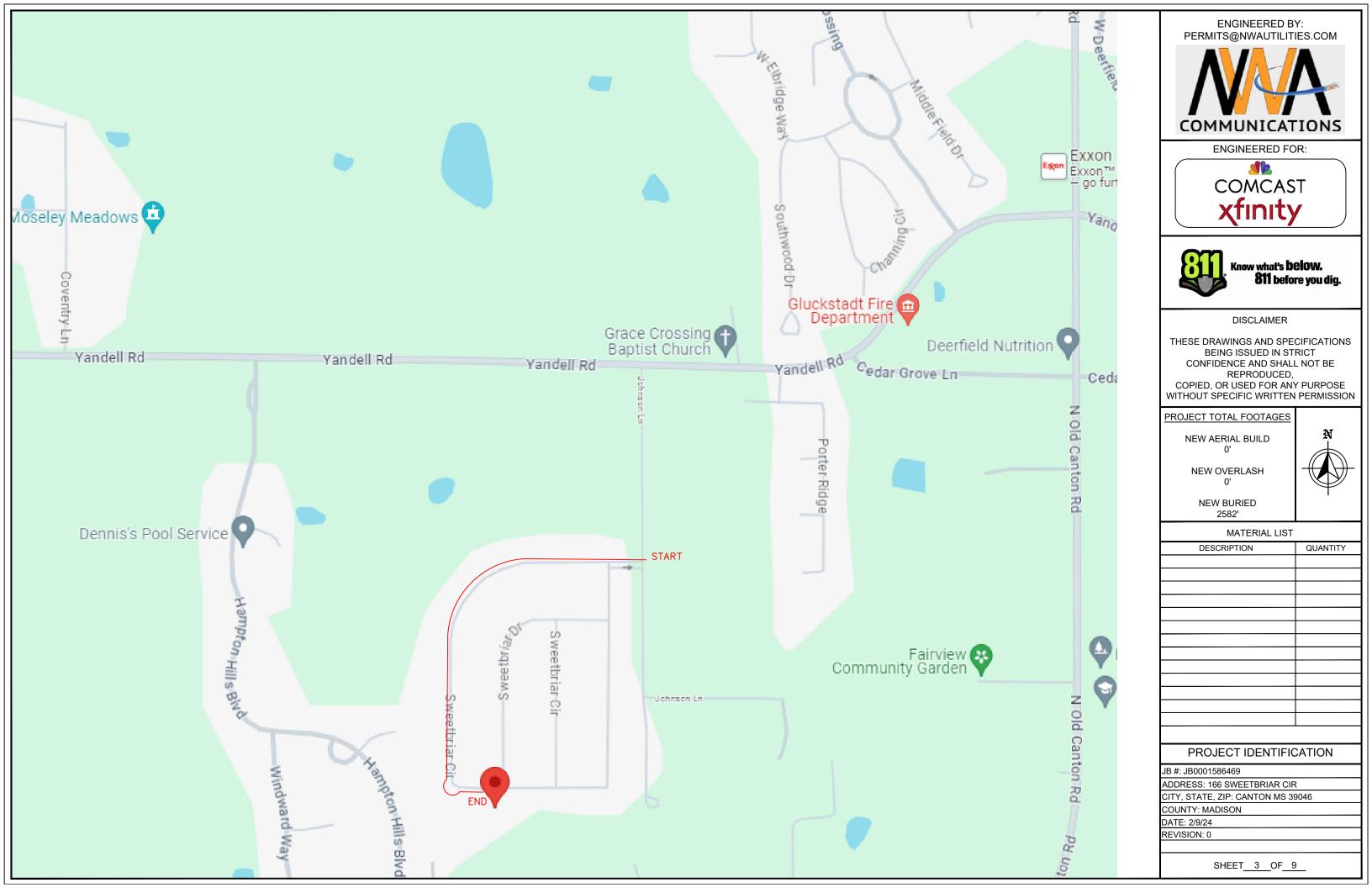
#### MATERIAL LIST

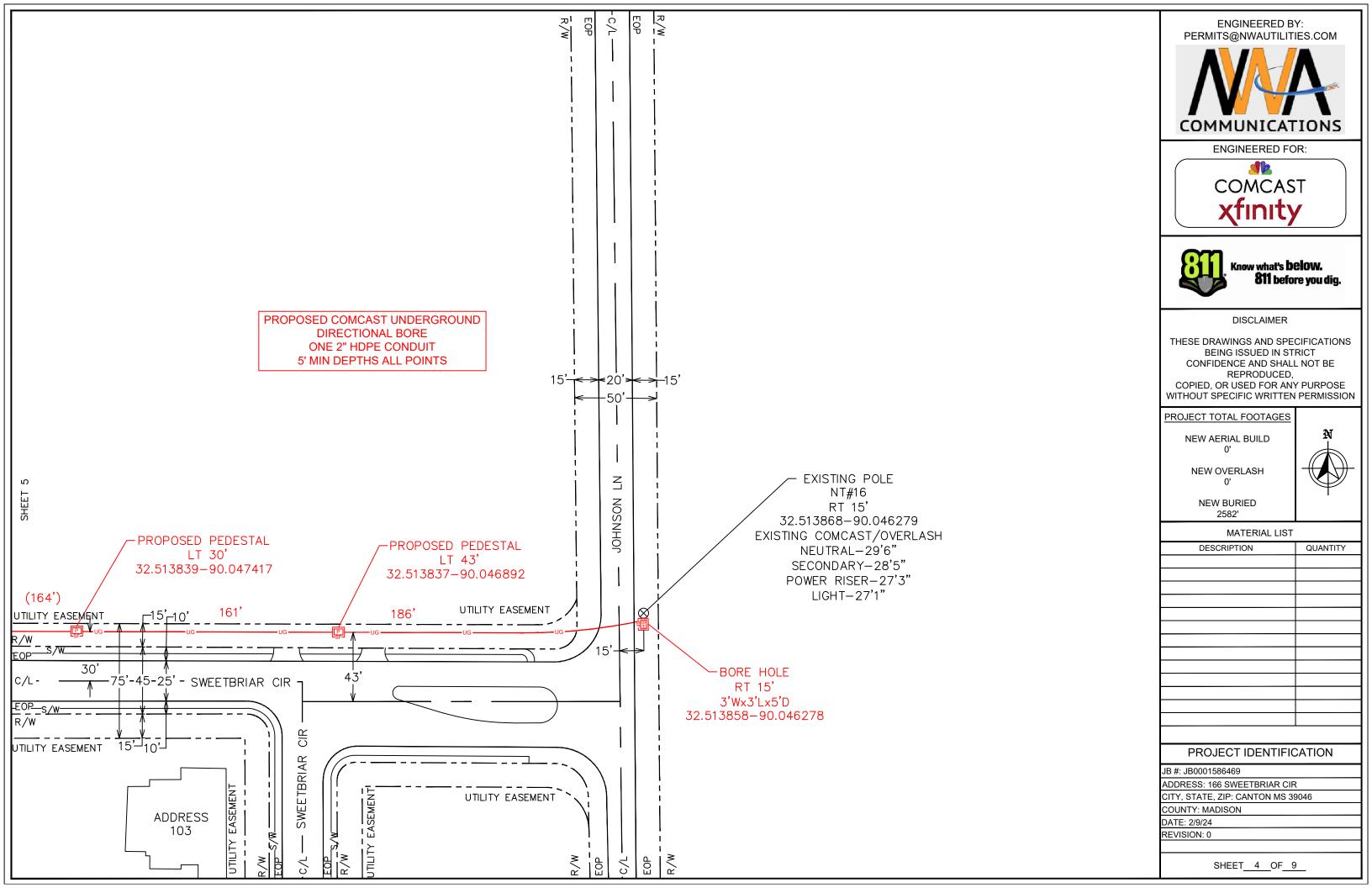
DESCRIPTION	QUANTITY

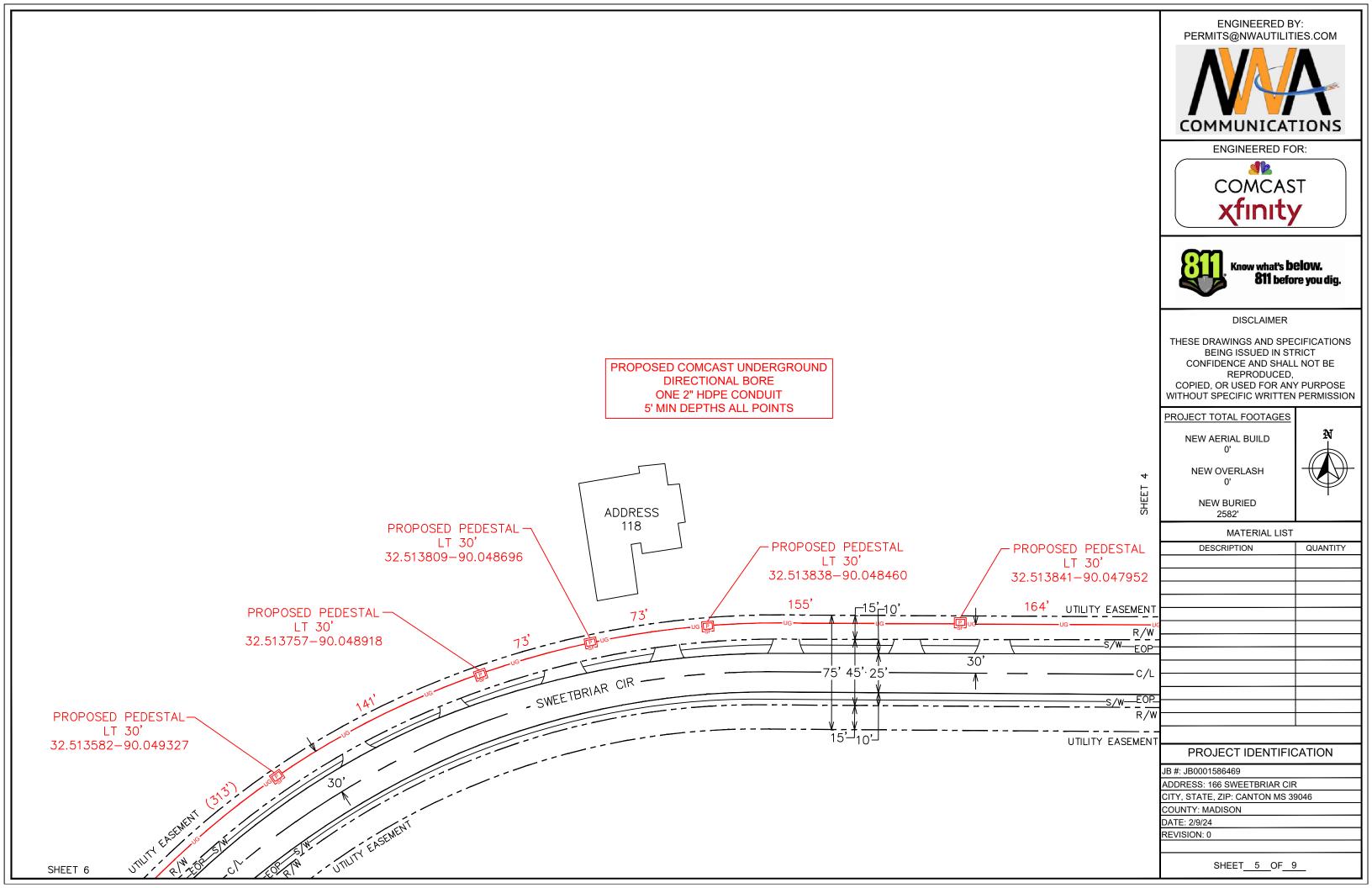
### PROJECT IDENTIFICATION

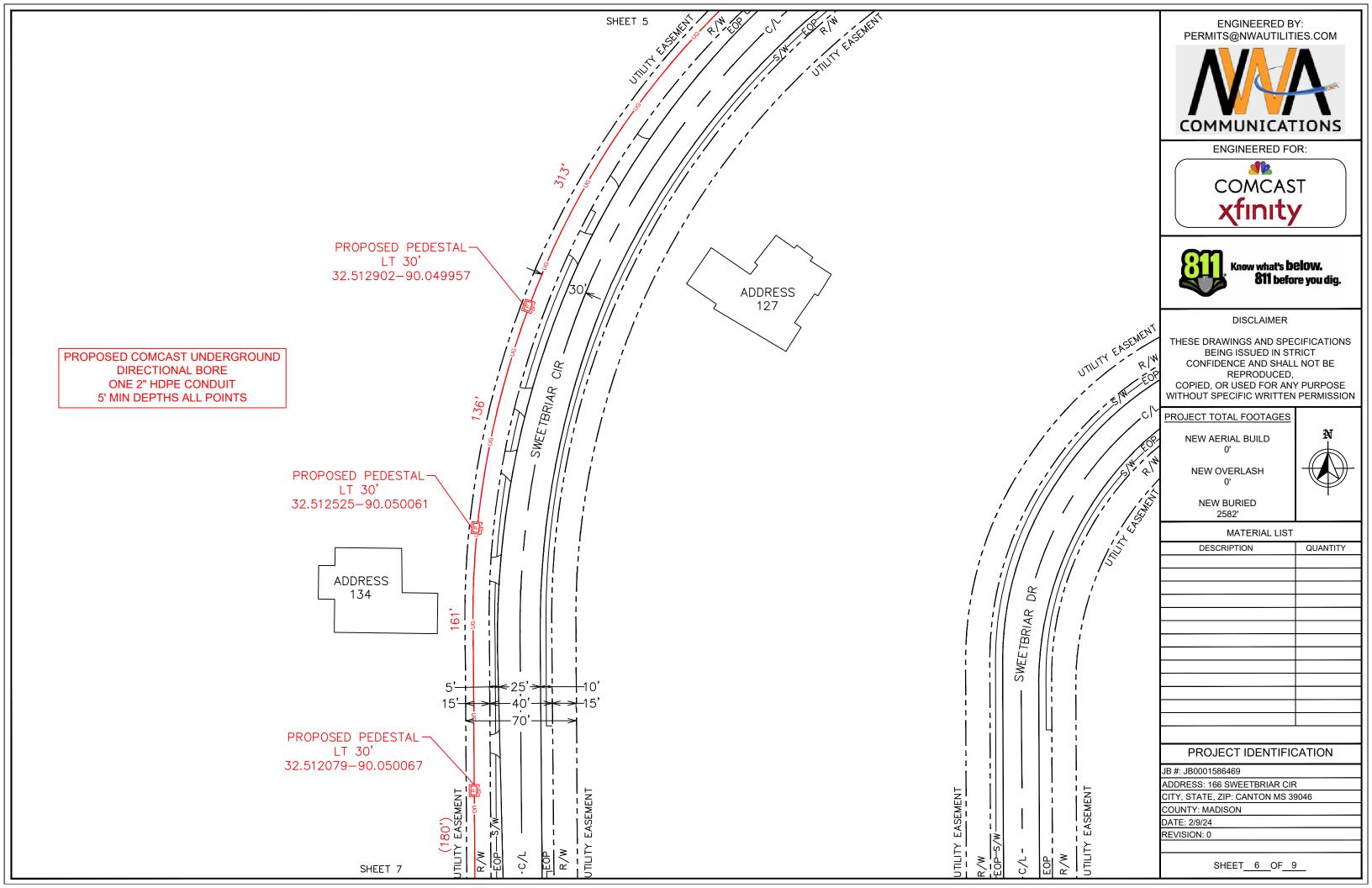
JB #: JB0001586469
ADDRESS: 166 SWEETBRIAR CIR
CITY, STATE, ZIP: CANTON MS 39046
COUNTY: MADISON
DATE: 2/9/24
REVISION: 0

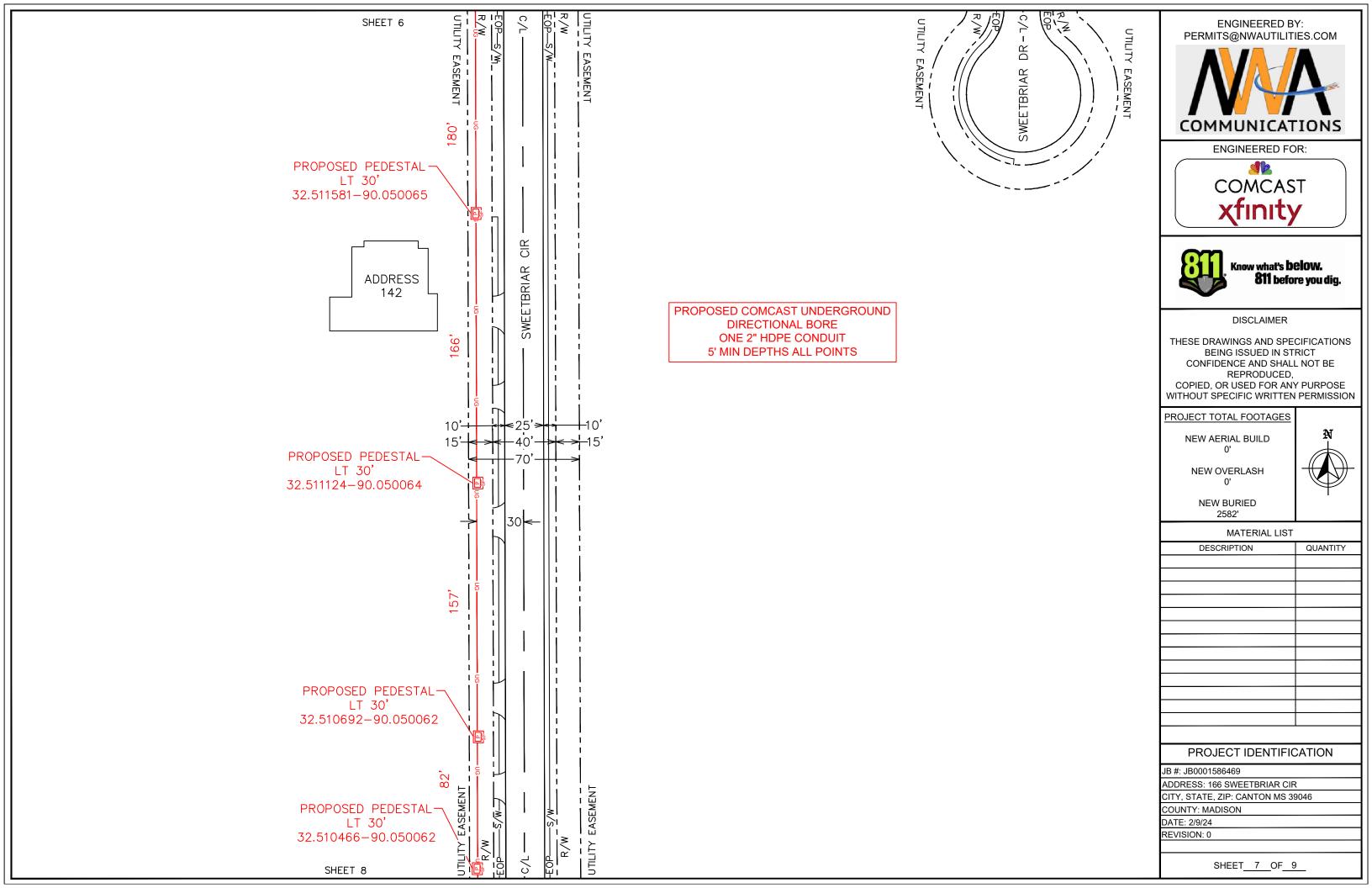
SHEET 2 OF 9

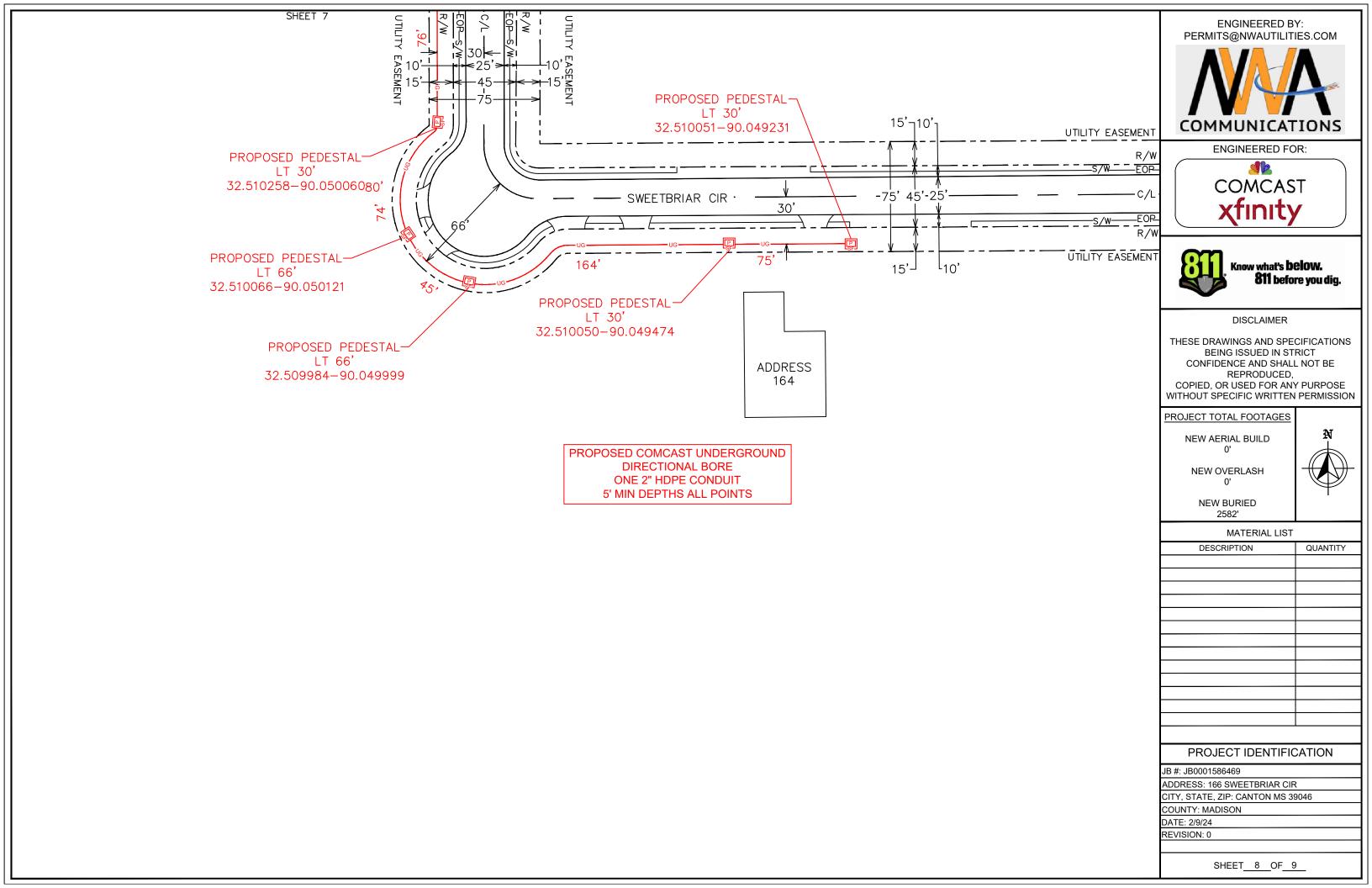


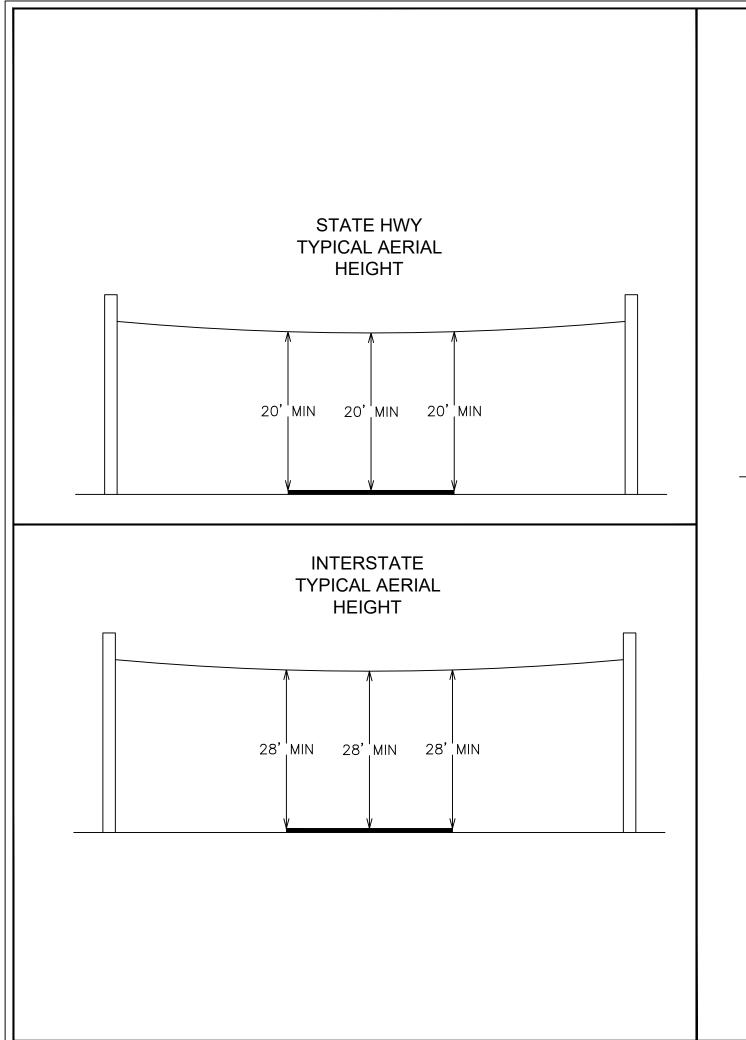


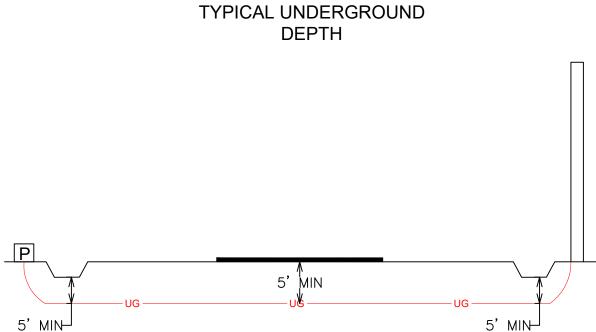














ENGINEERED FOR:





DISCLAIMER

THESE DRAWINGS AND SPECIFICATIONS
BEING ISSUED IN STRICT
CONFIDENCE AND SHALL NOT BE
REPRODUCED,
COPIED, OR USED FOR ANY PURPOSE
WITHOUT SPECIFIC WRITTEN PERMISSION

### PROJECT TOTAL FOOTAGES

NEW AERIAL BUILD 0'

NEW OVERLASH

NEW BURIED



MATERIAL LIST

DESCRIPTION	QUANTITY
•	

### PROJECT IDENTIFICATION

JB #: JB0001586469

ADDRESS: 166 SWEETBRIAR CIR

CITY, STATE, ZIP: CANTON MS 39046

COUNTY: MADISON

DATE: 2/9/24

REVISION: 0

SHEET 9 OF 9